# Rural Transport Intervention Strategy





Development of Limpopo Rural Transport Strategy



#### **Capricorn District**

### Tarring of D4050 from Kappa to Mashushu



Lepelle-Nkumpi LM Mafefe





# Development of Limpopo Rural Transport Strategy



#### **Capricorn District**

Tarring of D3088 and D3287 from Eldorado Village to D1589

Blouberg LM Elldorado





# Development of Limpopo Rural Transport Strategy



#### **Vhembe District**

# Introduction of a Scheduled Public Transport Service amongst villages (Tshituni, Musekhwa, Maranikhwe, DoliDoli, Khomela)

Makhado LM








## Development of Limpopo Rural Transport Strategy



#### **Vhembe District**

#### Tarring of D3910 from P277/1 to Tshikondeni Mine

Mutale LM Bende Mutale





# Development of Limpopo Rural Transport Strategy



#### **Mopani District**

#### Tarring of D2510 from Ka-Xitlakati to the R529








# Development of Limpopo Rural Transport Strategy



#### **Mopani District**

#### Tarring of D11 from Lemondokop to the R81

Letaba LM Lemondokop





# Development of Limpopo Rural Transport Strategy



#### **Waterberg District**

#### **Construction of a Public Transport Facility in Vianna**



Magalakwena LM Vianna





# Development of Limpopo Rural Transport Strategy



#### **Waterberg District**

#### **Rehabilitation of Internal Road Network in Maeteletsa**









# **Development of Limpopo Rural Transport Strategy**



#### **Sekhukhune District**

# Provision of Public Transport & Road Infrastructure for the Leolo Mountain Village



Makhuduthamage LM Ga-Moela






## Development of Limpopo Rural Transport Strategy



#### **Sekhukhune District**

# Upgrading of D4177 & D4176 from Shakung Village to R37

Tubatse LM Shakung Village





# Development of Limpopo Rural Transport Strategy

